# REPORT ON SECTORAL INPUT TRAINING FOR LSG DM PLAN COORDINATORS

2<sup>nd</sup> February 2021 to 9<sup>th</sup> February 2021

Organized by
Kerala State Disaster Management Authority
Govt. of Kerala



State Emergency Operations Centre (SEOC)
Kerala State Disaster Management Authority (KSDMA)
Observatory Hills, Vikas Bhavan P.O, Thiruvananthapuram, Kerala, India. Pin – 695033
Email: seoc.ksdma@kerala.gov.in

Tel/Fax: +91 (0) 471 – 2364424 Web: sdma.kerala.gov

# TABLE OF CONTENTS

INTRODUCTION	2
TRAINING SCHEDULE	2
TRAINING	3
DAY 1 - Hydrology	3
DAY 2 - Rural Development	3
DAY 3 - Agriculture	4
DAY 4 - Building safety and Urban Planning	5
DAY 5 - Safety Engineering	7
CONCLUSION	7
ANNEXURES	8
PHOTOS FROM THE SESSION	8
ATTENDEES	8
PRESENTATIONS	9
DAY 1 – PPT	9
DAY 2 – PPT	13
DAY 3 – PPT	14
DAY 4 – PPT	16
DAY 5 _ PPT	21

#### INTRODUCTION

Preparation of Disaster Management Plan by every Self Government Institutions is an important component of the Nammal Namukkayi campaign formulated in People's Planning mode. For this, every local self-government institution has prepared its disaster management plan, incorporating preparation steps and mitigation measures. And Approved by each District Disaster Management Authority and District Planning Offices

Local Self Governments of Kerala are now capable of starting plan implementation from the very beginning of financial years by preparing annual plans. Now the annual plan formulation 0f 2020-21 is going on. Local self-government institutions are giving special thrust for the creation of a new Kerala in 2020-21.

So, this has become an important role for all LSGDM plan coordinators, to review, and upgrade the projects mentioned in the local self-government disaster management plans. Sectoral input sessions were planned in a way that will help to enhance the knowledge on sector-specific, which could easily connect with location-specific hazards, and give feedback to the LSGs to properly target, more effective, and creative. Better disaster resistance and resilience can be ensured. The sectoral input sessions were started on the 2<sup>nd</sup> of February and ended on the 9<sup>th</sup> of February; all the topics were immensely helpful for plan coordinators for an understanding, to get back to LSG's on preparatory and mitigation activities in detail.

#### TRAINING SCHEDULE

Sl. No	Date and Time	Topic	Moderator	Resource Person
1	02-02-2021	Hydrology	Sriram A	Dhannu Dhanapalan
	03.30 pm to 05.00 pm		LSGDM Plan Coordinator,	Hydrologist,
			Trivandrum	KSDMA
2	03-02-2021	Rural	Gauri N Gaush	Tinoj John
	03.30 pm to 05.00 pm	Development	LSGDM Plan Coordinator,	Rural Development
			Kollam	Specialist, KSDMA
3	05-02-2021	Agriculture	Sreenidhy Ramachandran	Dr. Aswathy S. Nair
	03.30 pm to 05.00 pm		LSGDM Plan Coordinator,	Agricultural
			Pathanamthitta	Development
				Specialist, KSDMA
4	08-02-2021	Building	Muhammed Shalik N,	Reshma T Vilasan
	03.30 pm to 05.00 pm	safety and	LSGDM Plan Coordinator,	Urban Planner,
		Urban	Alappuzha	KSDMA
		Planning		Indu V
				Architect, KSDMA
5	09-02-2021	Safety	Ani Thomas Idiculla,	Alen Abraham
	12.00 pm to 01.30 pm	Engineering	LSGDM Plan Coordinator,	Safety Engineer,
			Kottayam	KSDMA

#### **TRAINING**

#### DAY 1 - Hydrology

The Meeting started at 3.35 pm with the welcoming of Sriram A, LSGDM Plan Coordinator In the session Mr. Dhannu Dhanapalan detailed on Dam break, Flood, and Drought as the major Hydrological Concern along with coastal intrusion in Kerala. And explained about Excessive pollution of freshwater sources, Eutrophication, Erosion & Deposition, and Water Transport Accidents, its causes, and mitigation measures. The session progressed by explaining Reasons for Floods, which includes Global Climate Scenario, Lack of accurate climate-related flood forecasting models, Lack of disaster preparedness in the wake of 2018 floods. And manmade factors

In the next phase, he explained Mitigation measures from Floods i.e., the multireservoir systems optimization problem requires defining a set of rules to recognize the water amount stored and released by the system constraints. River Flood Routing, in flood forecasting, hydrologists may want to know how a short burst of intense rain in an area upstream of a city will change as it reaches the city. And proper management of reservoirs and regulators

He also detailed Disaster prevention, Hazard assessment, Vulnerability assessment, Risk assessment. Protective engineering solutions and Disaster preparedness. He concluded the presentation with the following points; global climate change may cause the repetitive occurrence of floods, landslides, and cyclones repeatedly in our near future, disaster Preparedness, Disaster pre & post evaluation is of prior importance to reduce future impacts, All government and allied agencies, their data and resource person can be used to bring out an efficient flood forecasting and decision-making model, Lives and property of many can be saved by proper planning and execution of good mitigation strategy. The session also tried to project the LSG DM Plan from a Hydrological perspective and gave few project suggestions.

#### **DAY 2 - Rural Development**

Gauri N Gosh, DM Plan Coordinator-Kollam, started the meeting at 3.30 pm by welcoming everyone to the session. She invited Tinoj John, Rural Development specialist from KSDMA to handle the session on the topic – Rural Development.

Tinoj started the session with a quote by M K Gandhi - "The soul of India lives in its villages"- and explained the idea behind the quote. The session progressed by looking at the importance of Rural Development and the various dimensions. Explained the need to evaluate projects based on the output it has generated. Some of the major economic indicators of Rural Development include — Agricultural production, economics, Education, Health, Infrastructure, Transportation, and Social Participation.

Tinoj tried to connect the relation between DRR and Rural Development, and how Rural Development can be viewed through a DRR perspective. He stressed the importance to include DRR measures in Rural Development practices in-order to shape a disaster-resilient rural community. As observed by him, climate change, change in land use pattern, and unsustainable agricultural practices are all contributing to the vulnerabilities of the rural population, increasing their chances of getting affected by a disaster. He opinioned to build a safety net that would buffer the effect of a disaster, leaving more space for the people to bounce back. Such an approach requires the utilization of existing local resources, sharing past experiences and observations, and involving rural youth and skilled professionals in DRR activities. Tinoj also mentioned social tourism as a means of income generation for the rural communities, it is sustainable as compared to traditional tourism practices and it also helps to build awareness in people about the need to protect environmentally sensitive areas. While concluding the session, He discussed the projects that could be included in the LSG DM Plan. The session ended with a brief Q&A, the participants were able to clear their doubts and share their views on the topic. Joe John George, State project officer, KSDMA, shared a few points related to the LSG DM plan and Rural Development as a reply to Muhammed Shalik's question. Gauri concluded the session at 5 pm by delivering a vote of thanks.

#### **DAY 3 - Agriculture**

The Meeting started at 3.30 pm with the welcome address of Mrs. Sreenidhy Ramachandran, LSG-DM Plan Coordinator, Pathanamthitta District. She moderated the session and invited Dr. Aswathy S. Nair to handle the session on the topic "Agricultural View on drought and flood" with help of a PowerPoint Presentation.

The session was fully focused on the drought, types of drought as well as mitigation measures to tackle the drought. The scope for including the agricultural aspects in the disaster management plan of local self-governments was also discussed in the session. Drought is one of the most dangerous phenomena that adversely affected the agrarian sector over some time. The types of drought listed in the presentation were, Agricultural Drought, Mario logical Drought, and Hydrological Drought. The host shared the guidelines on managing drought published by National Disaster Management Authority (NDMA) during the session. The adverse effect of drought on agriculture was listed as an increased fire hazard, increased risks of land degradation, livestock and wildlife death, etc which has the oblivious potential to reduce the crop yield. Decentralized participatory planning and implementation of projects and programmes for the sustainability of natural resources for environment protection was suggested. The need for modern and scientific agricultural practice among farmers to reduce the risk of drought and land degradation has also come into discussion in the training programme. The history of present intensive agriculture was discussed briefly in the session in chronological order to understand soil as a buffer system. The indicators of drought were detailed in the session. The presentation ended with a discussion on mitigation plans to resist the drought through soil conservation mechanisms. The question-and-answer session was very fruitful to clarify the doubts regarding the topic. Mr. Dhanu Dhanapalan, the hydrologist actively took part in the discussion with the addition of hydrological aspects. Dr. Aswathy S. Nair clarified the doubts of the attendees regarding drought-related agrarian problems. The focus of the session was limited to drought and its various aspects. Mr. Joe John George, State Project Officer, KSDMA managed the rush of comments regarding the session. Mrs. Sreenidhy Ramachandran delivered the vote of thanks at the end.

### DAY 4 - Building safety and Urban Planning

The meeting started at 3.30 pm. Muhammed Shalik gave the welcome address. Due to the network issue from the moderator, Joe sir permitted to start the session and he invited the presenters to carry on the topic "Building safety and urban planning"

The first part of the session was handled by Reshma T Vilasan, Urban planner On the topic "Risk sensitive urban planning". She started by talking about some basic concepts of disaster management. Followed by the different terminology in disaster management like Hazard, Vulnerability, Mitigation, Preparedness, and Response, etc. Then pictorial depiction of the disaster management cycle was shown, Hazard risk vulnerability analysis and the steps to undertake while doing HRVA were briefly discussed, the core of the session was about the Risk sensitive planning. That 10 steps in risk-sensitive planning include; Comprehensive assessment of hazard, risk, vulnerability, and capacity, Application of planning law and regulation for addressing risks, Development of base maps to mark risk areas, Participatory approach to address local concerns, Revision of existing development plans, Formulation of the project that incorporates the risk-sensitive component, Public awareness for the increased knowledge base, Capacity buildings for planning as well as implementation, Focus on needs of children, women, elderly and differently-abled people, Addressing budget requirements for risk-sensitive planning

She also mentioned how to design the LSG DM plans with comprehensive risk-sensitive planning techniques. The session was also tried to focus on the environment planning, out of infrastructures designing like physical social and economic and social infrastructures. Also, the need for green buildings. The pictorial depiction of the Instruments for the implementation of disaster risk reduction was shown in the presentation. And Gave a brief idea about the steps involved in the city disaster management plan like land-use planning for disaster risk reduction, urban risk factors with the help of some pictorial depiction of infrastructures from different cities.

Reshma T Vilasan stated that disaster management is the practice of collaboration of various line departments and said that without the coordination of these departments, proper disaster mitigation management measures cannot be done. She ended up her side of the session by pointing some key strategies for risk-sensitive urban land use planning and conveyed the

gratitude with a message of "Disaster Risk Reduction cannot prevent the occurrence of hazards but can reduce the impacts of hazards..."

The second part of the session was handled by Indu V, Architect SDMA. Mr. Muhammed Shalik invited her to present on the topic "Building safety and LSG DM plans".

Indu V began the session by giving a clear-cut idea about what she is going to present with a pictorial depiction of the following heads. She mainly concentrated on 3 sectors which are;

- Multi-hazard resilient construction
- > Retrofitting
- Building safety in LSG DM plans.

She started by explaining about multi-hazard resilient building, which has been already discussed before during the training session. So, she went through the recap of the previous information. She pointed out the concepts of hazard resilient structure and stated that "the hazard resilient is not hazard proof, it only saves lives and minimize the damage". She tried to talk from the perspective of LSG DM plans and how to incorporate these resilient structures ideas with LSG DM plans like where to build, what to build with, how to build etc. with the help of some pictures in her presentation.

Then comes to the area of Retrofitting for disaster risk reduction, started with the basics of retrofitting and why it is performed and the disaster perspective on the importance of retrofitting in the critical lifeline structures like hospitals, schools, community halls, etc. and also mentioned the different steps involved before doing retrofitting practices like; What are the threats, which building to retrofit, Rapid visual analysis, how to retrofit, Gathering resources. And concluded the topic "Building safety in DM plans" Which is the most understood and relevant section in DM plans, and shared her vision and some of the suggestions to be added and to modify the LSG DM plans. what are the changes that should come in chapters 4 and 6 of the LSG DM plans and added some points to improve both structural and non-structural mitigation, strength, and weakness in the area? When it comes to chapter 6, she said that the mapping of vulnerable households and settlements at the root level will makes the LSG DM plan to the next level and useful for future mitigation works. Some of the suggestions including RVS detailed assessment and retrofitting of a selected few critical lifeline building as a pilot project. The presentation ended up by giving all these ideas in a nutshell. Then Muhammed Shalikh handled the final Q&A session and requested all the participants to shoot the specific subject-oriented questions/doubts and it was a little bit lengthy session because of the two orators but the Q&A session went well and the meeting ended up by a vote of thanks of Mr. Muhammed Shalik.

#### **DAY 5 - Safety Engineering**

The Meeting started at 12.05 pm with the welcome address of Mr. Ani Thomas Idiculla, LSG-DM Plan Coordinator, Kottayam District. He moderated the session and invited Mr. Alen Abraham to handle the session. Alen Abraham presented on the topic "Safety Engineering "with help of a PowerPoint presentation. The session was focused on manmade disasters. He explained two fundamental theories - Birds Pyramid Theory; the relationship between serious accidents, minor accidents, and near misses, and proposes that if the number of minor accidents is reduced then there will be a corresponding fall in the number of serious accidents. Dominos Theory; All accidents, whether in a residence or a workplace environment, are the result of a chain of events.6 steps of control measures explained as to eliminate, substitute, isolate, engineer controls, administrative controls, and PPE.

He explained different types of industrial fire as; Pool fire-fire on a stationary liquid surface, such as that of a pool of liquid hydrocarbon. Jet fire-when a hydrocarbon release from a pressurized source is ignited close to the source of the release. Flash fire-is a sheet of flame that moves through a cloud of gaseous or vaporized hydrocarbons, without any accompanying shock-wave. And discussed two types of explosions BLEVE and UVCE. Petrochemical transportation accidents mainly happened to LPG tankers, public gatherings, and fireworks (Puttingal tragedy), hazardous materials-(HAZMAT) can include explosives, flammable and combustible substances, poisons, and radioactive materials. Crash blackspots etc. are the main topics covered in the presentation. He concluded the presentation with certain suggestions, DM plans should be location-specific, learn from events and consider a database of previous events to prioritise the risk and identify the worst-case scenario at a location. The question-and-answer session was very fruitful to clarify the doubts regarding the topic. Mr. Alan clarified the doubts of the attendees regarding the categorization of fire accidents, possible methods to prevent biological waste dumps, etc. Ms. Reshma V added her points on the classification of disasters. Mr. Joe John George, State Project Officer, KSDMA added his note on disasters and DM plans of LSGs. The focus of the session was limited to the prevention of fire accidents only. Mr. Joe John George, State Project Officer, KSDMA delivered the vote of thanks at the end.

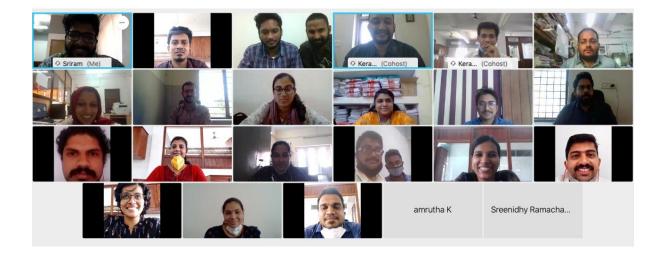
#### **CONCLUSION**

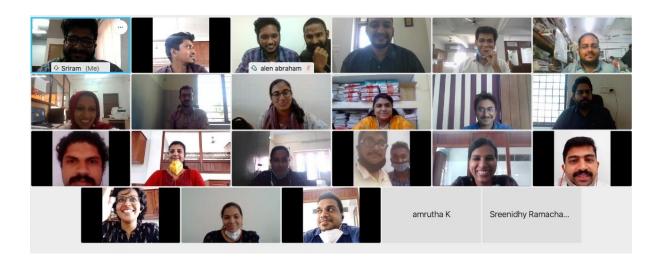
The whole sessions were highly motive and sharpened the knowledge on hydrology, agriculture, urban safety, and rural development, which could help LSGDM plan coordinators to get back to the local government, and assist on their disaster management plans, it will ensure all the DM plans will have all the sector-specific components.

The sessions were followed by a feedback form, which is attached herewith. <a href="https://docs.google.com/forms/d/e/1FAIpQLSczvzBJ21dVUkmatXZc2m3OgZfcnPsY\_zv44k">https://docs.google.com/forms/d/e/1FAIpQLSczvzBJ21dVUkmatXZc2m3OgZfcnPsY\_zv44k</a> 44TJikPu1cUA/viewform?usp=sf link

### **ANNEXURES**

### PHOTOS FROM THE SESSION



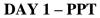


#### **ATTENDEES**

- Mr. Joe John George, State Project Officer, KSDMA.
- Mr. Dhannu Dhanapalan, Hydrologist, RKI Project, KSDMA
- Mr. Tinoj John, Rural Development Specialist, RKI project, KSDMA
- Dr. Aswathy Nair, Agricultural Expert, RKI project, KSDMA
- Ms. Reshma Vilasan, Urban Planner, RKI project, KSDMA
- Ms. Indu V, Architect, RKI Project, KSDMA
- Mr.Alen Abraham, RKI Project, KSDMA

- Mr.Mrudu Krishna, Field Assistant, KSDMA
- Mr. Vignesh K R, Environment Planner, KSDMA
- LSG-DM plan Coordinators
  - Mr. Sriram A, Thiruvananthapuram
  - Ms. Gauri N Ghosh, Kollam
  - Ms. Sreenidhi Ramachandran, Pathanamthitta
  - Mr. Muhammed Shalikh, Alappuzha
  - Mr. Ani Thomas Idiculla, Kottayam
  - Mr. Ashhar Jabbar, Idukki
  - Ms. Aiswarya S, Ernakulam
  - Ms. Noushaba Nas, Thrissur
  - Ms. Asha V K Menon, Palakkad
  - Ms. Stephy Rajan M, Malappuram
  - Mr. Dev Anand, Kozhikode
  - Mr. Basil P V, Wayanad
  - Mr. Ashwin Madhanshekhar, Kannur
  - Mr. Ahemed Shafeeq P, Kasargod

# PRESENTATIONS





Technical
Presentation for
District CoOrdinators for
DM Review

PRESENTED BY: DHANNU DHANAPALAN HYDROLOGIST, KSDMA



#### Overview

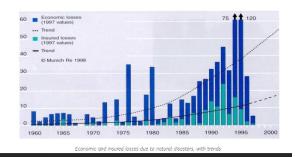
- > Introduction
- Review for Preparedness, AdapativeMeasures,Mitigation Strategies
- Conclusion

### Introduction

- ❖DAM BREAK FLOODS & DROUGHTS is the major Hydrological Concern along with COASTAL INTRUSION
- Similar concerns are, EXCESSIVE POLLUTION of fresh water sources, Eutrophiction, Erosion & Deposition, Water Transport Accidents
- $\bullet$  The 2018 floods awakened in the increased need of flood studies and flood mitigation strategies.
- ◆The great flood of 1924 may be considered as the worst flood till date, in technical terms it might be considered as the Design Flood(Q<sub>100</sub>). 3,368 mm of rain in a monsoon, which is 64% than the normal.

#### Reasons For Floods





#### Reasons For Floods

#### 1) Global Climate Scenario

- La Niña & Southern Climatic Cycle has given rise to Extreme Rainfall Events (ERE).
- \*ERE: The rainfall accumulated in 24 h in the range 64.5–124.4 mm is termed as heavy rainfall, and extremely heavy rainfalls lie in the range 124.5–244.4 mm

#### Reasons For Floods(contd.)

#### 2) Lack of accurate climate related flood forecasting models.



#### Reasons For Floods (contd.)

#### 3) Mismanagement of Reservoirs and regulators

- Most of our reservoirs are multi-purpose reservoirs, i.e power generation, irrigation, municipal needs, tourism and flood protection.
- Dam scheduling and spillway regulation, spillway operational manual should be strictly followed.
- All dams and regulators and cross drainage structures should have a vigilant authority with knowledge in Emergency action plans and strategies should be made aware to all dam and reservoir in-charges.



#### Reasons For Floods(contd.)

#### 4) Lack of disaster preparedness in the wake of 2018 floods.

- A good policy making, decision making keeping the aspect of hydrological and ecological impacts and enginnering skills was lacked during 2018 floods.
- Valid points from Gadgil committee report, Kasturi Rangan Report and Swaminathan Committee reports should be enforced.
- Irrigation and KSEB divisions should do their part on flood management. Engineers and officials should be more vigilant and trained for flood management,
- RTDAS, SCADA, DDMS for dams should be made reality as per Indian Spillway
- Learn from developed countries like Netherlands (similar situ of Kuttanad), Brazil, Amazonian countries.

#### Reasons For Floods(contd.)

#### 5) Man made factors

- > Overpopulation and over exploitation of resources
- Mining and Quarrying
- > Improper construction and illegal encroachments disrupting downstream flow
- Common drains and hydraulic infrastructure for storm water and sewerage in cities and towns
- Construction on hilly and vulnerable areas
- ► Lack of proper bank protection
- Disrupting natural flow of rivers by various means

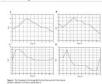
### Mitigation From Floods

### 1) Multiple-Reservoir Scheduling Using $\beta\textsc{-Hill}$ Climbing Algorithm


The multi-reservoir systems optimization problem requires defining a set of rules to recognize the water amount stored and released in accordance with the system constraints.

#### Mitigation From Floods(contd.)

#### 1) Multiple-Reservoir Scheduling Using $\beta\textsc{-Hill}$ Climbing Algorithm



Change in storage of 4 dams with time interval



# Research Proposal for Climate based flood inundation forecasting



#### Mitigations from Floods (contd.)

#### 3) River Flood Routing

- ➤ Routing is a technique used to predict the changes in shape of a hydrograph as water moves through a river channel or a reservoir.
- ➤In flood forecasting, hydrologists may want to know how a short burst of intense rain in an area upstream of a city will change as it reaches the city.
- Flood routing is a procedure to determine the time and magnitude of flow (i.e., the flow hydrograph) at a point on a watercourse from known or assumed hydrographs at one or more points unstream.
- The hydrologic models need to estimate hydrologic parameters using recorded data in both upstream and downstream sections of rivers and by applying robust optimization techniques like One Dimensional Saint Venants Equation

#### Mitigations from Floods (contd.)

#### 2) Proper management of Reservoirs and regulators

- > Dam scheduling and spillway regulation, Indian spillway operational manual should be strictly followed.
- ➢ All dams and regulators and cross drainage structures should have a vigilant authority with knowledge in Emergency action plans and strategies.
- > All safety procedures and periodic checks should be followed by those assigned duties for.

### Mitigations from Floods (contd.)

#### 4) Better Administrative and decision making

- A well defined disaster management policy for the state encompassing each type of disaster, its preparedness, and its mitigation should be enforced.
- Efficient water resource management at domestic household to reservoir level shall be done.
- >Stormwater drains and Sewerage drains shall be made separate wherever possible.
- Swaminathan Commission report's Kasturirangan Commission and Gadgill Committee report's valid points shall be applied to Kuttanad
- ➢An Interactive GIS based Evacuation-Flood-Climate model should be made possible by unified data-sharing of Govt agencies and their resource personnel.
- ➤ Climate Resilient construction techniques needs to be adopted.

Disaster prevention is the planned reduction of risk to human health and safety.

This may involve modifying the causes or consequences of the hazard, the vulnerability of population or the distribution of the losses.

The following activities form part of hazard mitigation:

 Hazard assessment: determining the type of hazardous phenomena that may affect the area, their frequency and magnitude, and representing on a map which areas are likely to be affected;

 Vulnerability assessment assessing the degree of loss that these events will cause to population, buildings, infrastructure, economic activities, etc.

 Risk assessment: quantifying the numbers of lives likely to be lost, the number of persons injured, the cost of damage to property and disruption of economic activities caused by the events, and preparation of maps indicating the risk areas. Restrictive zoning. implementation of the risk maps in development plans, and development of laws to enforce these plans. Public acquisitions of hazardous areas; removal of unsafe structures; obligatory informing, potential buyers of real estate on hazardness of the site; include hazardness in insurance policies of real estate.

Protective engineering solutions the construction of engineering works to protect the elements at risk from a potentially disastrous event. For example dikes, floodwalls, slope stabilisation works, erosion control works, cyclone shelters etc

D.GASTER, WAVRGEWENT, SIGNINGTHA, 2017

Building codes: the definition of standards for the construction of buildings and infrastructure, so that are able to withstand a disastrous event of a certain magnitude/intensity. For example: earthquake resistant building codes or the construction of houses on poles in frequently flooded areas.

Informing population: public information and education on hazards and risks in the area.

Disaster preparedness: all those activities that are intended to be prepared once a disastrous event is going to happen, so that people can be evacuated, protected or rescued as soon as possible. It involves the following activities

- Preparation of a disaster plan: co-ordination with all emergency services, governmental organisations and the public. Establishing an organisation for emergency operations.
- Anticipating damage to critical facilities: construction of a number of disaster scenarios, in which damage to critical facilities (main roads, hospitals, buildings of emergency organisations, etc.) is anticipated, and the consequences evaluated.

### Review for Preparedness

#### DAM BREAK

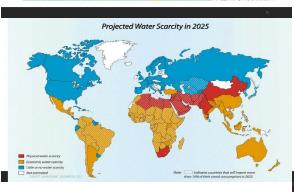


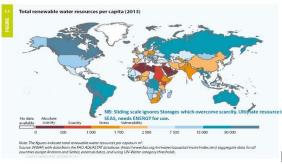


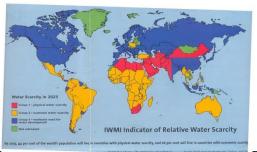
. 24:

#### MULLAPERIYAR DAM









#### Conclusion

- The global climate change may cause repetetive occurance of floods, landslides and cyclones repeatedly in our near future.
- Disaster Preparedness, Disaster pre & post evaluation is of prior importance to reduce future impacts
- All government and allied agencies, their data and resource personnel canbe used to bring out an efficient flood forecasting and decision making model.
- LIVES AND PROPERTY OF MANY CAN BE SAVED BY PROPER PLANNING AND EXECUTION OF GOOD MITIGATION STRATEGY



# Sectoral Input Session-Day 2

RURAL DEVELOPMENT

#### **RURAL DEVELOPMENT**

- India Lives in its village- Mahatma Gandhi
- RD- Is a comprehensive term
- Process of Improving quality of life and economic well being
- According to 2011 census 68.84% are lives in villages

#### Dimensions-

- Economic, social and political
- Inclusive rural development
   Women, Tribal, Differently abled,
   plantation workers etc.

### Indicators

- Agricultural Production
- Economic
- Education
- Health
- Infrastructure
- Transportation
- Social Participation

# DISASTER RISK REDUCTION AND RURAL DEVELOPMENT

- Possibility of New Rural- Disaster Resilient
- Climate Change
- Land use
- Agricultural Activities
- Utilization of Local resources
- > Past experience and other observations
- Rural Youth and Skilled professionals
- Recognition of stakeholder participation
- Social tourism

### LSG DM PLAN in RD Perspective

- Chapter wise analysis
- People's participation
- Emergency response teams
- Considerable Projects suggested (coastal areas, forest areas, involvement of MGNREG etc)

#### DAY 3 - PPT

#### AGRICULTURAL VIEW ON DROUGHT AND FLOOD

Dr. ASWATHY.S NAIR

#### DROUGHT - SLOW ON SET

- Drought is more and more a dangerous phenomenon in agricultural land.
- · Precipitation is the largest single determinant of drought.
- . Temperature and other climate elements are also important.
- . It is not uncommon for drought periods to be accompanied by higher summer temperatures
- Often, people do not react to drought like they do to other sudden disaster such as earth quakes, cyclones and floods.
- Drought condition develops over a period of time and without immediately perceptible changes to environment.

#### TYPES OF DROUGHT

 Agricultural drought : Are the droughts that affect crop production or the ecology of the range.

 Meteorological drought- Is brought about when there is a prolonged period with less than average precipitation

Hydrological drought : Is when the water reserves available in sources fall below the statical average

#### DROUGHT AND AGRICULTURE

- · Reduced crop, rangeland, and forest productivity

- Reduced energy production
- · Reduced opportunities and income for recreation and tourism
- Increased livestock and wildlife death rates
- · Increased risks of land degradation
- · Damage to wildlife, forests and fish habitat

#### THE DROUGHT POLICY APPROACH - INHERENT

- · Integration, through joint planning by the concerned sectors
- Decentralization as well as participatory planning and implementation
   Synergy between the long-term development and the short-term emergency response to drought
   Prioritization of mitigation and response measures
- Timed, location-specific short and medium-term actions and measures, before during and after drought
   Adaptation to climate change through resilience building
- · Sustainability of natural resources and environmental protection
- Building on what exists using relevant tools and practices already in place for the different sub-sectors (crops, land, water, animal production, fisheries, forestry, etc.

#### SOIL AS A BUFFER SYSTEM

- Soil is one of the most important water storage in nature.
- . It means that water content in the soil is very significant parameter which significantly depends on quality of soil.
- During the last few decades, intensive agricultural practices decrease water infiltration intensities into the soil profile and lower water accumulation by soil profile compaction.
- Drought and flood potentials increase due to soil compaction, it is necessary to mitigate by soil quality improvements implement in the agricultural practices.

#### SOIL AS A BUFFER SYSTEM

- Nomad nature of man
- water is "blue gold" for nature and society
- "Fighting for water saving and against water threats" should be fundamental practice of agriculture to fight against disaster.
- Regulation of soil water regimes is well known in agriculture
- Brought new progressive and effective practices in agriculture but simultaneously led to soil degradation as well.

#### INDICATORS

- Patchiness or absence of vegetation
- · Rill and sheet erosion Surface crusts
- Pale surface soil colour and absence of organic matter
- Cloddiness
- · Restricted root growth

#### INDICATORS

- Soil compaction as physical degradation of soil was observed
- Sub soil hardening
- Reduction in water logged area
- This amount of water is affecting not only by conditions for plant cover of soil, but represents the
  portion of rainfall water which can be saved by soil and territory for many kinds of functions in
  nature

#### HOW TO MANAGE

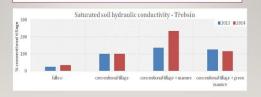
- Increased awareness of the problems associated with soil compaction and subsoil compaction
   Subsoiling (higher energy input and it was not effective for a long period)
   New knowledge about it brought new ideas

- · Zero tillage
- Srip tillage
   Conservation tillage (Min 30% area should be has residual)
- · Organic farming (Crop rotations, cover crops, manuring, residue mulch, and compost)

# TABLE 1 . SOIL MOISTURES (IN %) BEFORE AND AFTER INFILTRATION EXPERIMENTS

Depth in cm	Before inf	iltration	After infiltration		
	Subsoiled	No subsoiled	Subsoiled	No subsoiled	
0-15	15.98	15.11	29.78	25.07	
15-30	17.42	17.88	20.52	19.87	
30-45	17.49	18.71	20.81	19.44	
45-60	18.98	17.98	19.42	19.01	
60-75	19.7	18.9	19.48	18	

### FIG. 1 RESULTS FOR WATER HOLDING CAPACITY FOR DIFFERENT TYPE SOIL CULTIVATION AT THE SITE OUBENICE, PRACHOV AND TREBSIN



#### HOW TO FACE

- · Alternate crops
- · Alternate variety
- · Promote short duration variety
- Promote less water intensive crops
- Advocate crop diversification, mixed cropping of main crop with drought tolerant companion
- Drip irrigation

#### CONTD..

- Store water in ditches along fields.
- Install water measurement devices that keep track of water use.
- . Use water from deep aquifers instead of surface water

#### TABLE.2 CROP CONTINGENCY PLAN

Crop affected due to inadequate rains	Alternate crops
Paddy	Gram, pulses, oilseeds and fodder
Maize	Pulses and oilseed
Cotton	Soyabean and pulses
Sugarcane	Pulses and fodder

#### FLOOD

- Floods may vary in intensity and duration, from a few hours to a period of months, and may also at times be forceful and unpredictable.
- Improving water distribution, by putting in place water control structures, can allow better control
  of water and reduce erosion, water logging and other risks.
- · Dikes and soil bunds
- · Drainage ditches
- · Improving water infiltration
- · Contour bunding



#### AGRICULTURAL IMPACTS

- · Loss of standing crops
- Impact on stored seeds, tools and facilities is significant.
- Fertilizers are usually not stored therefore losses of fertilizer were lower compared to seeds.
- Seed losses will affect both the winter and summer season starting in October and January respectively, as well as the next monsoon season beginning.
- Coping mechanisms such as borrowing money from the informal market and purchase on credit will be employed to replace lost assets, leading to a likely increase in debt.

#### AGRICULTURAL IMPACTS

- Damage to irrigation systems and infrastructure was reported in most areas assessed.
- Irrigation schemes need to be rehabilitated in time for the summer season starting in January which mainly relies on irrigation.
- Seasonal agricultural labour is considered one of the most important sources of income for poor households including female-headed households.
- The impact caused by the flood significantly reduced seasonal job opportunities in the agriculture sector and these are expected to decrease even further during the upcoming measoon harvesting senson and the following winter season.
- Resulting reductions in yield will impact on income generation for all farmers

#### SOURCES

- Indian Metrological Department (IMD website)
- Kerala State Disaster Management Authority (Website)
- Kerala Agriculture Department (Website)
- India.gov.in

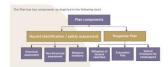
#### DAY 4 - PPT



#### Role of Urban Managers

Urban local bodies need to play a major role in the disaster preparedness planning. Major roles of the urban local bodies before and after a disaster are

- Preparation and updating of DM plans
- Participation and coordination in response activities
- · Conducting activities such as damage assessment and relief distribution for recovery from the event



### Land Use Planning for Disaster Risk Reduction Urban Risk Factors

- · Informal construction made up of substandard materials
- A built environment susceptible to natural hazards resulting from unregulated building practices
- Historical buildings that are not restored or properly secured for hazards.

- · Physical densification of settlements
- High concentration of business investments and economic assets
   Convergence of vital networks, along with critical facilities and









City Disaster Management Plan Steps for preparation of City Disaster Management Plan





Map and list the existing capacity, identify the gaps and take suitable initiatives for effective disaster response and recovery

Integration of disaster mitigation planning into land use planning

#### The preliminary activities include

- Preparatory work (data collection, research and analysis of available documentation)
- Creation of a project team
- Coordination with ULBs and field investigation
- Formulation of the risk-sensitive land use plan
- Drafting of zoning ordinance
- Formulating and implementing building codes vulnerability
- Inter-institutional coordination Strengthening of local institutions.



The vulnerability of a region may be reduced by adopting 2 basic principles:

- Ensuring connectivity to other regions for availing external help at the earliest in cases of emergency.

Key strategies for Risk - Sensitive Urban Land Use planning

Planning fool

Specific measure

Reduction of dunger to property. to). Expected on density — mixer sigilates is inspired on buildnise area allowed and analysis. Measure the five in the buildings before the design that (see the significant of the sign colleges:
Persole adequate space which can be used as reduge areas like an open opener during
Reduction in its ord life
Reduction on the adequate ROW to facilitate resourced of emergency vehicles often a
Fast resour of canadiscipation relief Sublication of tive bank slopes and redevelopment of riverways.

Construction of a occure system for laying electrical or LV cables.

Local andorstes to enforce that all near and existing buildings means for public use and

Minimize the loss of life due to buildings control positions of the control of the cont Education of informal ordinal and people residua, in small resources to properly
Reduction of seed for execution.

A more decongrated and classes classes about the contract of the contract of the classes contracted and classes co

Reduction of loss of He and property connectivity with neighboring areas post disaster Ency evacuation Reduction in flooding

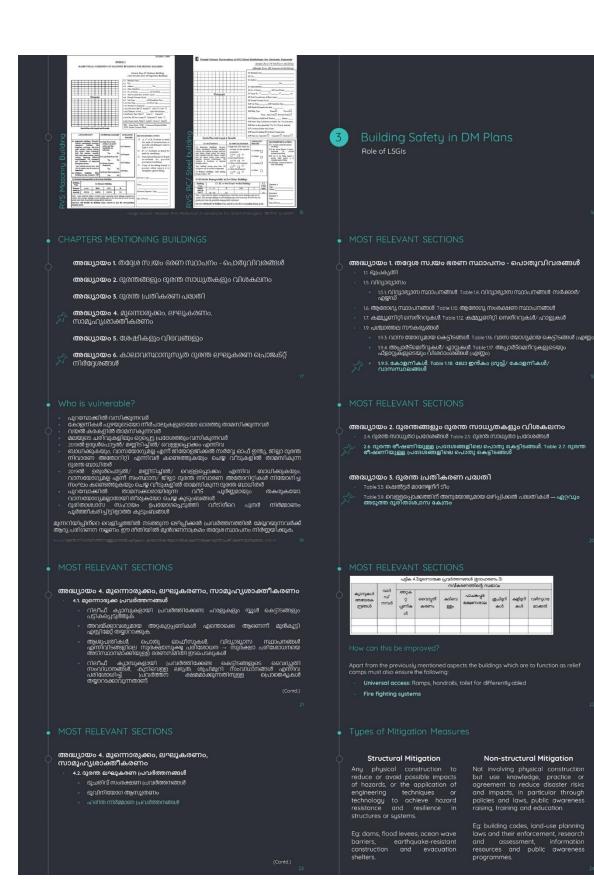
Disaster Risk Reduction can not prevent hazards from taking place,



Reshma T Vilasan Urban Planner, RKI Project KSDMA Phone - 9605705798 reshmavilasan@gmail.com upksdma@gmail.com







#### Structural Mitigation

- Construction of multi-purpose shelters (cyclone, floods etc.)
- shelters (cyclone, floods etc.)
  Retrofitting of unsafe houses or relocation.
  Retrofitting of critical life line buildings
  Safe dismantling of unsafe structures

#### Non-structural Mitigation

- Ensuring hazard resilience of houses
  Safety audit of critical lifeline
  buildings
  Capacity building: Masons, site
  supervisors, engineers, architects,
  builds on hazard resilient construction
  and other aspects of building safety.
  Registration of trained masons,
  engineers, architects etc.
  Conducting moschafilis
  Ensure strict compliance: KMBR,
  KPBR, CRZ regulations etc.

#### അദ്ധ്യായം 5. ശേഷികളും വിഭവങ്ങളും



അദ്ധ്യായം 6. കാലാവസ്ഥാനുസ്യത ദുരന്ത ലഘൂകരണ പ്രൊജക്റ്റ് നിർദ്ദേശങ്ങൾ

- $\mbox{RVS},$  detailed assessment and retrofitting of a selected few critical lifeline buildings as a pilot project
  - Stakeholders LSG Engineering, Concerned government departments (Egr. Department of Education in cose of retrofitting a school), Technical Institutions (CNVI engineering, Architecture), Professional bodies (The Institution of Engineers, Indian Institute of Architects etc.)

- Identify buildings for relief camps.
  Undertoke immediate repairs in houses and other buildings.
  Household preparedness Promotre a culture of preparedness.
  Annange for temporary shelter materials.

#### അദ്ധ്യായം 5. ശേഷികളും വിഭവങ്ങളും

maoumeel est out out out out out out out out out ou		gotewoggo	geomaticación calestración (muteros) (museos) geomaticación exacté must mustra-	അവശ്യക്ക് ഉച്ച്മാള് അവസ്ഥ (ഉച്ച്യാം ചെയ്യാപ്പ്യത്ത്വന്റെ സംവ്യാത്ത് സാക്ഷ്യത്തിന്റെ				
	esgria of			alo erm	eeneg al	(874) (84) (94)	ADAM VIOLEN SAME SAME VIOLEN	
myc4								_
1								
2								
0.000000	4				-			
3								
4								
easure!	diamont pack	SUAGOZ	- 7		h			
5	-			T T	T			
- 6					_			
as/eom	Summacon			-	-1	_		
7				1	_			
- 6	_				-			

അദ്ധ്യായം 6. കാലാവസ്ഥാനുസ്യത ദുരന്ത ലഘുകരണ പ്രൊജക്റ്റ് നിർദ്ദേശങ്ങൾ


- Mapping of vulnerable households and settlements (refer table 1.16, 1.18 and slide
  - Stakeholders: DDMA, Technical institutions (Engg. colleges, Polytechnic colleges etc.), Voluntary organizations, sannadhasena members with technical expertise etc.

അദ്ധ്യായം 6. കാലാവസ്ഥാനുസ്യത ദുരന്ത ലഘൂകരണ പ്രൊജക്റ്റ് നിർദ്ദേശങ്ങൾ

- Capacity building programmes on multi-hazard resilient construction, sustainable building practices, retrofitting and transitional housing for masons, site supervisors, engineers, architects, shelter management team etc.
  - Stakeholders: LSG Engineering, PWD Bulldings Wing, Technical institutions (CWI engineering, Architecture), Professional bodies (The Institution of Engineers, Indian Institute of Architects etc.), CREDAI, National level technical experts.

- Orange Book of Disaster Management 2 Monsoon Preparedness and Response Guidelines- KSDMA https://saimakerala.gov/in/wn-content/uploads/2019/12/Orange-Book-of-Disaster-Management-2-2020.pdf

#### DAY 5 - PPT



Domino Theory

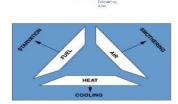
Bird's Pyramid

# INTRODUCTION- CONTROL MEASURES (3/3)



are the result of a chain of events.





Classes of fire	Description
Class A	Solid
Class B	Liquid
Class C	Gas
Class D	Flammable metals
Electrical fires	

The chain of events consists of the following sequential factors: ancestry and social environment, an individual's mistake, an unsafe action and/or physical hazard, the actual

These factors are described as dominoes, and the removal of any one of these five factors

accident, and an injury as the result of the preceding factors.

#### INDUSTRIAL FIRES (2/3)

- · Pool fire- A Pool Fire is a fire on a stationary liquid surface, such as that of a pool of liquid hydrocarbon.
- · Jet fire- A Jet Fire occurs when a hydrocarbon release from a pressurized source is ignited close to the source of the release.
- · Flash fire- A Flash Fire, in effect, is a sheet of flame that moves through a cloud of gaseous or vaporized hydrocarbons. without any accompanying shock-wave. It rarely lasts for more than a few seconds, and causes little damage to equipment and installations, but is fatal to individuals in its path.







### INDUSTRIAL FIRES (3/3)

#### Explosions

- BLEVE- Boiling Liquid Expanding Vapour Explosion - A BLEVE occurs when a liquefied, or occasionally a liquid, hydrocarbon is contained in a vessel exposed to an external fire.
- UVCE- Unconfined Vapour Cloud Explosion A UVCE is similar to a flash fire, except that in addition to the flame front, a pressure front, generated by the fire, moves through the cloud, at speeds of 100 m/s or greater.





### PETROCHEMICAL TRANSPORTATION **ACCIDENTS**

- · Most common- LPG tanker accidents
- · Major tragedies- Chala and Karunagapally
- · Blind spots in heavy vehicles









#### PUBLIC GATHERINGS AND FIRE WORKS

- Puttingal tragedy- 10th April 2016
- 111 people killed, more than 350 got injured.
- Minimum of 150 houses got damaged nearby.







## CRASH BLACKSPOTS

- more fatal or grievous accidents occur or 5 fatalities for 3
- As per MoRTH criteria
- improvement, road widening and lane traffic, signal
- Decreasing Pedestrian accidents by providing foot of bridges, under passages, zebra crossings etc
- Road maintenance and improvement works should be carried out safely with pre warnings as per MoRTH spe and Indian road congress(IRC) recommendations





#### OTHER AREAS TO FOCUS

- · Hazardous Materials (HAZMAT) can include explosives, flammable combustible substances, poisons and radioactive materials.
- Emergencies can happen during production, storage, transportation, use or disposal.
- · Dangerous rides in amusement parks.
- · CBRN disaster response.
- · Animal attacks.





#### CONCLUSION

- · Database of previous events.
- · Plans should be more location specific.
- · Learning from events.
- · Prioritize the risk.
- · Identify the worst case scenario.

